## Yokohama Minato Mirai 21 Corporation

Corporate Overview

Name; Yokohama Minato Mirai 21 Corporation Established; 23 February 2009 Started operations; 1 April 2009 Location; 3FL. Queen Mall, Queen's Square Yokohama, 2-3-5 Minato Mirai, Nishi-ku, Yokohama 220-0012, Japan Tel +81 45-682-0021 Fax +81 45-682-4400 URL http://www.minatomirai21.com/eng/

### Mission

To implement integrated area management on behalf of the multiple bodies involved in the Minato Mirai 21 development, in order to enhance the appeal of the district, to preserve and improve the quality of the urban environment, and to contribute to the growth of Yokohama as a vibrant international city of culture.

### Major areas of activity

### Urban development and coordination

Discussing the direction of overall urban development for the Minato Mirai 21 district, designing changeover to joint ownership, and studying measures, etc., in order to promote urban development in accordance with the changing times.

### Environmental measures

Developing activities over a wide range, from the physical infrastructure to the human aspects, aimed at reducing the burden on the global environment through the business and commercial activities, etc., of Minato Mirai 21.

### Culture and promotional activities

Disseminating information both inside and outside the district regarding conditions and activities in Minato Mirai 21. Promoting activities designed to preserve and improve urban amenities in order to form a better city.



### **Basic Concepts**

Encourage a rich, varied urban culture

The mutual influence of diverse activities will nurture a rich urban culture unique to Minato Mirai 21, a place we hope will be enjoyed by residents and visitors alike.

Create a safe urban environment with a high quality of life

Aim to create a handsome cityscape worthy of world respect, and an urban environment that all can enjoy in safety.

Cultivate, establish and promote the Minato Mirai 21 brand Create and promote a brand that will inspire respect and affection among all the diverse people

## connected to the district.

### MINATO MIRAI 21 INFORMATION 2015 Vol.86

Minato Mirai 21 Promotion Division, Urban Development Bureau, City of Yokohama 1-1 Minato-cho, Naka-ku,Yokohama 231-0017, Japan Tel +81 45-671-2038 Fax +81 45-651-3164

Asset Management Division, Port & Harbor Bureau, City of Yokohama Sangyo Boeki Center Bldg., 2 Yamashita-cho, Naka-ku,Yokohama 231-0023, Japan Tel +81 45-671-7341 Fax +81 45-651-7996

Yokohama Minato Mirai 21 Corporation

3FL. Queen Mall, Queen's Square Yokohama, 2-3-5 Minato Mirai, Nishi-ku, Yokohama 220-0012, Japan Tel +81 45-682-0021 Fax +81 45-682-4400

Published March 2015 Printed in Japan



# Y OKOHAMA MINATO



## CONTENTS

- 2 Yokohama A City in the Vanguard of Every Era
- 3 Minato Mirai 21 Project Objectives and Ideal City Image
- 5 Planning Principles and Urban Development Approach

### 7 Infrastructure for Disaster Preparedness and Urban Convenience

- ◆ Land Reclamation ◆ Land Readjustment
- Port Facility Improvement
- ♦ Utility Tunnels ♦ District Heating & Cooling System
- $\blacklozenge$  Earthquake-Resistant Domestic Berth
- Emergency Underground Water Tanks

### Ever-Expanding Transit Network

- ◆ Roads and Railways ◆ Buses and Water Traffic
- 10 Arterial Roads A Pedestrian Network
  - ◆ Linking Minato Mirai 21 to Neighboring Districts

### Urban Development Embracing Water and Greenery

- ◆ Aka-Renga Park (Block 2)
- ◆ Zou-no-hana Park (Block 3)
- ♦ Shinko Central Square (Block 8)
- ◆ CUPNOODLES MUSEUM PARK (Block 10)
- ♦ Kishamichi Promenade / Unga Park / Promenade (Block 17, etc.)
- ◆ Rinko Park (Block 19)
- ◆ Nippon-maru Memorial Park (Block 23)
- ♦ Grand Mall Park (Block 35, etc.)
- ◆ Takashima-Chuo Park (Block 51)
- ◆ Takashima Suisaisen Park / Waterside Promenade (Block 64, etc.)

### A Multipurpose Complex and a Great Place for Business

- Business
- PACIFICO Yokohama (Pacific Convention Plaza Yokohama) (Blocks 18, 22)
- Queen's Square Yokohama / Yokohama Minato Mirai Hall (Block 24)
- ◆ The Landmark Tower Yokohama / Dock Yard Garden (Block 25)
- ♦ Yokohama Port Museum (Block 23)
- Cross Gate (Block 26)
- 13 + Yokohama Sakuragi Post Office (Block 27)
  - ◆ FUJISOFT Building (Block 27)
  - ◆ TOC Minatomirai (Block 28)
  - Kenminkyosai Plaza Building (Block 29)
  - Bank of Yokohama Head Office Building (Block 30)
  - Nisseki Yokohama Building (Block 30)
  - ◆ Minato Mirai 21 Clean Center (Block 31)
  - ♦ Keivu Hospital (Block 32)
  - ♦ Kanagawa Prefectural Police Minatomirai Koban (Block 32)
  - ♦ MM21 District Block 32 Project (provisional name) (Block 32)

- 14 ♦ Minato Mirai Business Square (Block 33)
  - MM Park Building (Block 33)
    Minatomirai Center Building (Block 33)
  - ♦ MARK IS minatomirai (Block34)
  - Yokohama Museum of Art (Block 36)
  - Mitsubishi Juko Yokohama Building (Block 37)
  - Yokohama Media Tower (Block 41)
  - ◆ Leaf Minatomirai (Block 42)
  - ♦ MM Grand Central Tower (Block 42)
  - PRYME GALLERY MINATOMIRAI (Block 43)
- 15 ◆ ARUKAEFU (Block 44)
- Global Learning Center (Block 45)
  - ♦ Yokohama Blue Avenue (Block 46)
  - ♦ YOKOHAMA i-MARK PLACE (Block 46)
  - ♦ Yokohama Nomura Building (Block 46)
  - ♦ Yokohama Anpanman Children's Museum & Mall (Block 48)
  - Shincron Head Office / The Annex (Block 49)
- MM21 District Block 55-2 Development Project (provisional name) (Block 55-2)
- OK Minatomirai Head Office Building (provisional name) (Block 59 (A))
- MM Block 59 Division B Development Project (provisional name) (Block 59 (B))
- 16 ◆ Keihin Port Office, Kanto Regional Development Bureau, Ministry of Land, Infrastructure, Transport and Tourism(Block 59)
  - Yokohama Minatomirai Sports Park (Block 60)
  - ♦ Marinos Town (Block 61)
  - ◆ FUJI XEROX R&D SQUARE (Block 65)
  - Nissan Motor Co., Ltd. Global Headquarters (Block 66)
  - ♦ YOKOHAMA MITSUI BUILDING (Block 67)
  - High-rise urban residential accommodation (Blocks 32, 39, 40, 41, 50, 59)
- 17 ◆ Yokohama Shintoshi Building / Yokohama Sky (Block 68)
  ◆ Yokohama Marine Disaster Prevention Complex (Block 1)
  - ♦ Aka-Renga Soko (Block 2)
  - MM21 Shinko District Block 4 Development (Provisional name) (Block 4)
  - ◆ JICA Yokohama (Block 11-1)
- - ◆ Audi Minato Mirai (Block 11-2)
  - ◆ THE GRAND ORIENTAL MINATOMIRAI (Block 11-2)
  - Yokohama Minatomirai Manyo Club (Block 11-3)
  - ◆ Yokohama World Porters (Blocks 12, 14)
  - Yokohama International Seamen's Center "Navios Yokohama" (Block 13)
  - ◆ Yokohama Cosmo World (Block 15, etc.)
  - ♦ ANNIVERSAIRE MINATOMIRAI YOKOHAMA (Block 16)

### 19 History of Minato Mirai 21

21 Minato Mirai 21 Development Map

# Yokohama - A City in the Vanguard of Every Era

For more than 150 years since the opening of its port. Yokohama has been fulfilling its role as a representative port city of Japan, with its functions being passed down from generation to generation to the present. While taking advantage of its historic properties and rich nature of hills, rivers and ocean, Yokohama is undertaking urban development in pursuit of becoming an international cultural city that is vibrant and independent.



### Yokohama: Leading Japan into the Future

Since the opening of its port in 1859, Yokohama has been prosperous as a place of exchange for people, cultures and goods from around the world while cultivating an open, enterprising spirit. It is also where modernization of Japan originated and has been developing as a city that is open to the world. Even today, it is growing as an international city with a population of 3.71 million people.

Yokohama has a highly developed urban environment required for business, including one of the largest international trading ports in Japan, a high degree of accessibility from various parts of the Tokyo metropolitan area such as the re-expanded, internationalized Haneda Airport, green living environment, competent human resources and the extensive market of the Tokyo metropolitan area.

Not only a perfect base for business, Yokohama is a vibrant, entertaining city that is extremely popular with both domestic and overseas tourists, and a favored site for conventions – in 2013 the city hosted the Fifth Tokyo International Conference on African Development (TICAD V), for example. In this publication we focus on Minato Mirai 21, a remarkable initiative. Minato Mirai 21 is now firmly established as an outstanding business environment that also offers fascinating glimpses of history and stunning waterfront scenery. Each day, 98,000 people come to work here. Each year, 76 million people come to visit. Minato Mirai 21 is already one of the strongest people magnets in Japan, and yet it's still a work in progress. Future plans include a greater focus on business and commercial entities, accompanied by cultural and artistic activities that make full use of the port's historical and cultural assets. Our aim

is to shape an urban environment that will attract creative

Content of

support

Subsidy

\_

 $\bigcirc$ 

Tax

eduction

Ο

 $\bigcirc$ 

industries and individuals.

Amount of

Small and

medium

enterprises

100 million

ven or more

less than 500

million ven

500 million

yen or more

capital invested

Large

enterprises

1 billion yen

or more, less than 5

billion ven

5 billion yen

or more

## Business Support

# Support in accordance with the Ordinance for encouraging companies to set up business locations in the City of Yokohama (Minato Mirai 21 District)

### Support for investment in construction/equipment

<Eligibility>

- When acquiring a fixed asset (land, building, depreciable property) to establish one's office.
- When acquiring a fixed asset to establish a building for rent of which portion to be rented out as offices exceeds a certain size. (In this case, portions to be rented out as a hotel or facilities for tourism and entertainment are also eligible for support.)
- When acquiring a fixed asset to establish a facility for attracting customers.
- [Tax reduction] The tax rates for fixed asset tax and city planning tax will be reduced to 1/2 for 5 years.

[Subsidy]The city will provide a subsidy calculated based on the costs of acquiring the land, building or equipment (the amount of capital invested).[Subsidy rate]Headquarters / research centers / hotel / facilities for tourism and entertainment: 12% of the amount of capital invested Buildings<br/>for rent: 10% of the amount of capital invested Offices: 5% of the amount of capital invested

[Max. amount] Buildings/equipment: 4 billion yen

Land: 1 billion yen (when acquiring a building at the same time as the land)



## 📕 Yokohama Today

Area	435.21 km	(February 1, 2015)
Population	3,710,824	(February 1, 2015)
Households	1,632,451	(February 1, 2015)
Gross municipal product	12.5960 trillion yen	(2011)
Per capita income	2,920,000 yen	(2011)
Value of trade through Yokohama Port	10.9216 trillion yen	(2013)
Private business establishments 126,803		(February 1, 2012)
Private-sector employees 1,428,600		(February 1, 2012)
Japanese head offices of foreign companies 176		(2014)
Listed companies (including companies listed on the OTC market) 107		(September 2014)
Universities and colleges 13		(December 19, 2014)
Junior colleges		(December 19, 2014)

### Support for establishing a business location as a tenant, etc.

<Eligibility> When renting an office with a size of 100 employees or more to establish a headquarters function, research center. [Subsidy] The city will provide a subsidy (up to 100 million yen/year) equivalent to the amount of corporate inhabitant tax (the amount calculated based on corporation tax rate) for 4 years (5 years for foreign companies). \* Certain conditions must be satisfied in order to receive each support. \* There are other support systems for companies to establish business locations in the City of Yokohama. \* Please refer to the homepage below for more details. Investment Guide: http://www.city.yokohama.lg.jp/keizai/yuchi/support/ Contact Information: Business Development Division, Economic Affairs Bureau, City of Yokohama TEL: +81 45-671-2594 Minato Mirai 21 Promotion Division, Urban Development

Bureau, City of Yokohama TEL: +81 45-671-3517

## Primary Objectives -

### 1. A More Independent Yokohama

Prior to the Minato Mirai 21 project, Yokohama's city center was divided into two areas: the Kannai/Isezakicho District and the Yokohama Station Area District. Minato Mirai 21 District consolidates and integrates the two areas and concentrates companies, shopping centers and cultural facilities in these areas. This creates jobs and bustling recreational areas for citizens, invigorates the local economy and establishes an economic infrastructure that enhances Yokohama's self-sufficiency.

### 2. A Transformed Role for the Port

The introduction of wide expanses of parkland and green space, such as Rinko Park and Nippon-maru Memorial Park, is creating a waterfront environment where people can relax and enjoy themselves. The port also houses a variety of international conference facilities and central port administration services.

### 3. A Decentralized Capital Region

The Minato Mirai 21 project is designed to facilitate decentralization of the official, commercial and international conference functions formerly concentrated in Tokyo and to promote more balanced metropolitan development.



## Urban Vision

### 1. A Round-the-Clock Cosmopolitan Cultural City

PACIFICO Yokohama (Pacific Convention Plaza Yokohama) integrates office, cultural and commercial facilities in proximity to urban housing, enabling the area's extensive convention facilities to serve as a center for cross-cultural exchange. A lively, appealing, cosmopolitan city in tune with trends from across the globe is emerging.

### 2. A 21st Century Information City

Minato Mirai 21 is an information city, buzzing with a constant stream of economic and cultural information. It is attracting a cluster of high-tech, knowledge-intensive, global enterprises' executive HQ and R&D operations, as well as divisions of many government agencies.

### 3. An Inviting City Offering Ample Waterfront, Green Space and Heritage

Harmony between people and nature is emphasized, highlighting the waterfront's charm and treasuring green spaces. Preserving the Aka-Renga Soko (red brick warehouses) and stone docks evoking Yokohama's historical heritage, Minato Mirai 21 forms a spacious city environment framed by the sea and attractive greenery, and steeped in historical ambience.

## Direction for Minato Mirai 21 —

Minato Mirai 21 is the only area in Japan to be designated under three separate provisions – as a Future City, a Comprehensive Special Zone for International Competitiveness Development, and a Designated Urban Renaissance Urgent Redevelopment Area. The area plans to take full advantage of the benefits deriving from these designations in order to enhance its international competitiveness.

### **FutureCity**

### Submission and implementation of FutureCity policies responding to environmental issues, aging of society, etc.

The FutureCity concept describes an advanced model city designed to provide a successful example of a response to environmental issues, an aging society, etc. Since the very beginning of development, Minato Mirai 21 has aimed to become a world-renowned urban environment with systematic energy-saving infrastructure facilities, an environmentally-friendly transportation network, and an urban landscape making full use of its waterfront and greenery advantages.

We will continue to develop, publicize and enhance the attractiveness of the area, implementing initiatives such as the Yokohama Smart City Project and Minato Mirai 2050 Project to create an active, constantly growing urban space.

### Keihin Coastal Area Life Innovation Comprehensive Special Zone for International Competitiveness Development

### Contribute to life innovation by holding conventions in medical care, biotechnology, etc. and attracting related businesses

Minato Mirai 21, together with the Suehiro and Fukuura areas of Yokohama and the Tonomachi area of Kawasaki has been designated a Comprehensive Special Zone for International Competitiveness Development with the aim of creating an integrated industrial and functional hub that will become an engine of economic growth for Japan.

Minato Mirai 21 has become a center of information transmission via the medical science and bio-technology related exhibitions held at Pacifico Yokohama. For the future, we will continue to contribute to growth in medical and health care related fields by promoting medical science and similar conferences, and attracting related enterprises to locate here.

### Designated Urban Renaissance Urgent Redevelopment Area

## Promote urban development businesses contributing to strengthening international competitiveness, and develop an infrastructure aimed at improving internal circulation and internal/external access for the district.

The center and bay front areas of Yokohama (approx. 233 hectares) including Minato Mirai 21 (Central District and Yokohama Station East District) have been given the status of a Designated Urban Renaissance Urgent Redevelopment Area to focus urban development efforts here with the aim of strengthening the area's international competitiveness.

In order for the area to drive national economic growth, the objective is to create an Asian hub generating new business opportunities by promoting development and area management.

## Minato Mirai 21 Master Plan

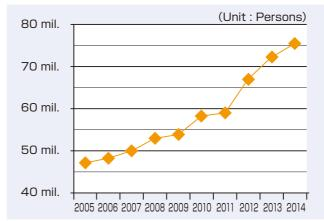


## Land Usage

Buildings (offices, commercial, residential, etc.)	87ha
Roads and railways	42ha
Parks and greenery	46ha
Port facilities	11ha

Total186ha

## Transition of Visitors

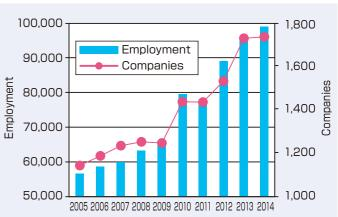


The master plan represents the basic image and does not accurately reflect the "District Plan" and "Basic Agreement on Town Development"

## Effects of the Minato Mirai 21 Project

Employment98,000 <2014>Visitors(Central & Shinko Districts)76 million <2014>Companies1,730 <2014>International conferences held42 <2013>Municipal tax revenues¥15.9 billion <Fiscal 2013>

## [For the city of Yokohama]



## Transition of Employment and Companies

# **Planning Principles and Urban Development Approach**

The Minato Mirai 21 project has been strategically designed to offer an aesthetically superb cityscape with broad public appeal. Building on the advantages of a waterfront location and the distinctive character of the Central and Shinko Districts, city planning concepts and approaches have been chosen to create desirable urban spaces where citizens can work comfortably, relax and have fun through leisure activities and shopping, and enjoy a secure, prosperous lifestyle.



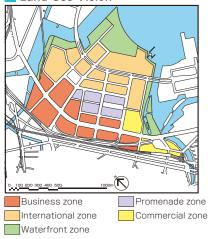
## Basic Agreement on Town Development

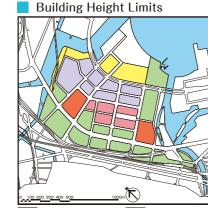
http://www.minatomirai21.com/city-info/development/rule/agreement.html In 1988 the Basic Agreement on Town Development under Minato Mirai 21 was signed between Central District landowners and other parties. The aim was for landowners to take the initiative in formulating rules for urban development, and then to share this basic philosophy in order to achieve balanced development. The agreement covers themes for urban development, vision for land use, and the following matters:

- Water and greenery Skyline, streetscapes and vistas
- Shared space (active placement of public art, etc.)
- Activity floors Octoor schemes and outdoor advertising Car and bicycle parks

With regard to buildings, it sets standards for minimum site scale, height, pedestrian networks and setback of exterior walls. In addition, it stipulates the urban management systems needed for advanced information services, disaster prevention, environmental support, and for smooth integration with adjoining urban districts.

Land Use Vision



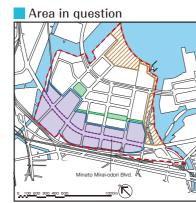


# Maximum height: 300m Maximum height: 100m Maximum height: 180m Maximum height: 60m Maximum height: 120m


## Guidelines for the Urban Landscape of the Central District

The aim is to improve the urban landscape in accordance with rules outlined in the Landscape Plan under the Landscape Act and the Urban Landscape Conference Zone in the Ordinance Governing the Creation of an Attractive Urban Landscape in Yokohama City. The basic topic headings are:

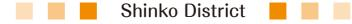




- District covered by the guidelines Minato Mirai-odori Blvd. District --- Wall position restrictions Important parks for urban landscape Important facilities for harbor landscape



-Road boundaries



## Redevelopment that Respects History and Scenery —

The Shinko District connects Minato Mirai 21's Central District with the Kannai-Yamashita District, whose history stretches back to the earliest days of Yokohama's port. The Shinko District was first developed in the early 20th century to house Japan's first modern port. Landmark structures like the Aka-Renga Soko (red brick warehouses) and stone pavements still attest to this legacy. While carefully preserving its historical monuments and port scenery, the Shinko District is being upgraded with facilities to support its port-related businesses and open spaces to make the most of the tranquil waterfront setting.

## Shinko Area Vision

The Shinko District has many distinctive features, from its numerous preserved historical landmarks to its island geography. Therefore, in contrast with the intensive land use and futuristic concept seen in the Central District, the Shinko District is pursuing a more relaxed streetscape that evokes the port and its history with the following themes:

### 1 Port Scenes and Historical Heritage

The historical legacy of a pioneering modern port combined with the unique feel of an island

### 2 Linking Up the Good Life

The fresh, new Minato Mirai 21 Central District connected with the historical Kannai-Yamashita District.

### 3 From Port to Portal

A portal for people and information to flow through and interact productively.

## Guidelines for the Urban Landscape of the Shinko District

### http://www.city.yokohama.lg.jp/kowan/business/keikan

In order to create an attractive cityscape, a set of guidelines has been established based on the Landscape Plan under the Landscape Act and the Urban Landscape Conference Zone in the Ordinance Governing the Creation of an Attractive Urban Landscape in Yokohama City.

### 1 Cityscape

(1) Design streets and buildings to evoke a sense of continuity, open to the sea. (2) Create a pleasant, open waterfront and shoreline.

### 2 History

(3) Preserve sightlines of the area's historic symbol, the Yokohama Red Brick Warehouses. (4) Limit building height and ensure design consistency to respect the historical nature of the area

### 3 Island

(5) Create a sequential scenery, making use of the area's historical and port-like qualities. (6) Create an enjoyable urban environment that encourages strolling. (7) Design in consideration of the views of the area from surrounding higher areas.

## Shinko District Plan —

In April 1997, the Minato Mirai 21 Shinko District Plan was adopted to foster a relaxed cityscape to contrast with the futuristic clusters of towers that make up the Central District.

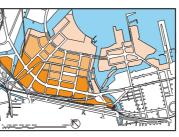


## Urban Planning (Zoning)

The objective of Minato Mirai 21 is to create a busy, attractive area that also offers employment to local citizens. Under the City Planning Law, the entire

area is designated a commercial area.





Pedestrian Network

••••••Width: Over 15m - Width: Over 6n Width: Over 12m ...... Width: Over 4m ••••••••• Width: Over 8m

> Grand Mall Square

Along Grand Mall.20m or lower within 10m of building line

Central District Plan –

character of the district

http://www.city.yokohama.lg.jp/toshi/tikukeikaku/c-010.html

To provide a firm legal status for the self-administered rules and

Development, the district plan stipulated in the Minato Mirai 21

Central District Plan was officially established in October 1989.

It provides detailed guidelines for building construction, parks

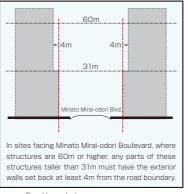
regulations specified in the Basic Agreement on Town

This ninth revision to the Plan was made in July, 2012.

and other facilities, to ensure they match the distinctive

## http://www.city.yokohama.lg.jp/toshi/mm21/keikan/

### Rules for Minato Mirai-odori Blvd. District



http://www.city.yokohama.lg.jp/toshi/tikukeikaku/c-036.html

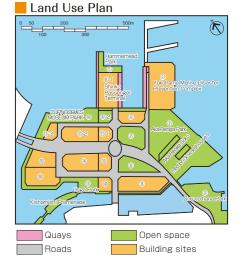
## Green Space Network

Minato Mirai 21 makes use of its waterfront location with numerous green spaces linked by promenades to showcase the special features of the

waterside environment. Including Grand Mall Park at the heart of the Central District, a green network covering the whole of Minato Mirai 21 is taking shape.

Parks and open spaces







Maximum allowable height is 31m Maximum allowable height is 20m Maximum allowable height is 31m Note: part of building may be as high as 45m

## Infrastructure for Disaster Preparedness and Urban Convenience

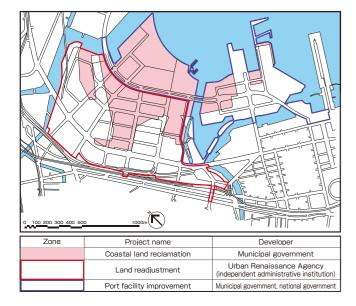
Most of Minato Mirai 21's infrastructure is the result of land reclamation, land readjustment and port facility improvement projects. These have provided disaster-proof infrastructure such as utility tunnels and an earthquake-resistant berth. In addition, various cutting-edge shared utility systems help support the functioning of this 21st-century city.



## Land Reclamation -

Forty percent of the land in Minato Mirai 21 is the result of land reclamation work, which was largely completed by March 1998.

Status | Central District: The Central District (59.9ha) was completed in April 1992 except for a limited area. The Takashima District (5.5ha) was completed in November 1996 Shinko District: The Ichimonji District (7.3ha) was completed in April 1995. Area between two jetties (1.2ha) was completed in March 1939. Schedule December 1983 to August 2015 Area 73.9ha Developer Municipal gov



## Land Readjustment -

A land readjustment program was the basis for developing the Minato Mirai 21 Central District. Re-plotting was implemented in June 2006, and the readjustment program was completed by March 2011.

- Work has been completed on Sakuragicho Station Square, Minato Mirai Odori, Status Routes 1 - 6 and other roads, Grand Mall Park and other park facilitie Schedule
- November 1983 to March 2011 (five-year liquidation period included). Area 101.8ha
- Developer Urban Renaissance Agency (independent administrative institution)
- History Nov. 1983 Construction Minister authorizes land readjustment for 35.1ha.
  - July 1987 Modification of land readjustment plan authorized (expanded to 63.4ha). Jan. 1989 Modification of land readjustment plan (expanded to 74.3ha). Mar. 1992 Former Takashima Yard District (21.9ha) authorized incorporated into
  - the area. Feb 1995 Modification of land readiustment plan authorized/extended to 2003
  - including 5-year liquidation period). Mar. 1999 Modification of land readjustment plan authorized(extended to 2010
  - including 5-year liquidation period; expanded to 101.6ha). Sep.2003 Modification of land readjustment plan authorized (expanded to
  - 101.8ha). Dec 2005 Modification of land readjustment plan authorized
  - June 2006 Land readjustment replotting announced.
  - Mar. 2011 Land readjustment completed.

## Port Facility Improvement

Port facility improvement efforts, including new green spaces, roads and other port-related facilities, are mostly complete.

Status | The development of Rinko Park, domestic berths and other facilities has been completed except in a few areas Start of work 1983

- 77.9ha Area
- Developers Municipal government, Ministry of Land, Infrastructure, Transport and Tourism

## Utility Tunnels

### The city's circulatory system

Utility tunnels in the ground under the main traffic arteries are used to facilitate Minato Mirai 21's vital shared urban utility services.

Situating these facilities under the roads effectively utilizes underground space, improves disaster-resistance and enhances the appearance of the city. These facilities were progressively installed from 1983 in the Central District as part of the Minato Mirai 21 development, and completed in 2004. Utility tunnels for electric power cables are currently being installed in the Shinko District.



Status | The main common utility tunnel runs for approximately 7.0km under Minato Mirai-odori Boulevard, Kokusai-odori Boulevard, Icho-dori Avenue, Kevaki-dori Avenue, Sakura-dori Avenue and Sakuragi-Higashi Totsuka Route, Eacilities Water pipes, communication lines, power lines, gas pipes, waste transport pipes, district heating and cooling ducts, etc. Developer | Municipal government

## District Heating & Cooling System -

### Ensuring greater energy efficiency

Making urban life even more convenient and secure, Minato Mirai 21 has adopted a districtwide cooling and heating system that centralizes the production, supply and control of processed air This is more energy efficient and minimizes pollution and the possibility of accidents. The central plant features an STL heat exchange and storage system that draws its power in the middle of the night, when electricity is cheap. A second plant uses a largescale, highefficiency turbo refrigeration unit to save energy and reduce CO<sub>2</sub> emissions. As the area served expands, more eco-friendly, higher efficiency heating equipment is being installed.

Status	The central plant and second plant are operating.	
Start of heating service	April 1989	
Area served	105ha (parts authorized by Ministry of Economy, Trade	e and Industry)*
Service area capacity	♦ Center Plant (Block 31)	Second Plant (
	6 floors above ground, 1 basement	Basement floo
	Floor space: 11,000 m	Floor space: 10
	Cooling capacity: 18,160RT*	Cooling capaci
	Boiler capacity: 128.6t/h*	Boiler capacity
Developer	Minato Mirai 21 District Heating and Cooling Co., Ltd.	
	*As of end of March, 2015	

## Earthquake-Resistant Domestic Berth

### Facilities to keep the city supplied even after a disaster

The domestic cargo berth (Block 21) handles daily commodities for Yokohama residents. Th quay is reinforced to withstand earthquakes so that it can transport supplies in the event of an earthquake or other emergency.

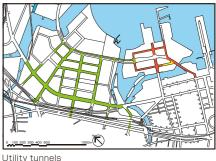
Status	The earthquake-proof wharf has been completed, and the area behind it can be used
Start of work	1985
Capacity	5,000 DWT class (2 berths)
Water depth	-7.5m
Quay length	260m
Developers	Municipal government, Ministry of Land, Infrastructure, Transport and Tourism

## Emergency Underground Water Tanks

### Emergency water tanks for drinking water

These emergency underground water tanks are designed to store drinking water for use in the event of a disaster or other emergency. They are connected to water pipes so that water flows through them constantly. Minato Mirai 21's four large-sized water tanks are capable of supplying drinking water for 500,000 people for three days in the event of disaster.

Locations	Yoyo Square : 1,000m <sup>2</sup> tank (completed 1993)
	Rinko Park : 700m tank (completed 1994)
	CUPNOODLES MUSEUM PARK: 1,300m tank (completed 2000)
	Takashima-Chuo Park: 1,500m tank (completed 2005)
Storage	4,500m² (total area)
Developers	Municipal government, Urban Renaissance Agency (independent administrative ir



Area developed

- Electric power cable tunnels
- Area currently served
- Area planned for development



(Block 24) ors 4-5 0,000 m<sup>2</sup> oity: 35,000RT\* v: 112.0t/h\*

ed as a temporary heliport





# **Ever-Expanding Transit Network**

Convenient access to Tokyo, other major cities and international travel is essential to a major city. The Minato Mirai 21 District has a highly developed traffic environment that can realize smooth transportation to both inside and outside the country.

## Roads and Railways -

### Just 20 minutes from Haneda Airport

The Minato Mirai 21 District is easily accessible from other locations. The rail journey from Tokyo Station takes about 30 minutes, and the subway ride from Shin-Yokohama Station on the Tokaido Shinkansen (bullet train) line takes about 15 minutes. The road journey from Haneda Airport takes about 20 minutes via the Metropolitan Expressway, and the road journey from Narita Airport takes about 85 minutes. Access to Minato Mirai 21 is smooth for those arriving on both domestic and foreign flights.

### Road and Rail Networks



Travel Time from Major	r Termina	S *The time required when changing trains is not included.
	Toyoko Line (Limited Express)	Minatomirai Line 3 min(Limited Express) Minatomirai
JR Tokaido Line	25 min	
Tokyo JR Yokosuka Line	30 min	JR Keihin-Tohoku Line -JR Negishi Line 3 min
Shinjuku JR Shonan-Shinjuku Line 29 min (Special Haneda	Rapid Service)	3 1111
Airport Keikyu Line 28 min (Airpo Narita	Rapid Service) rt Express)	
Airport JR Narita Express	87 min	JR Yokohama Line
For Kansai JR Tokaido Yokohama	11 min	3 min Yokohama Municipal Subway Sakuragicho
Shinkansen Line	11 min	4 min

### The Minatomirai Line

Pier Aka-Renga

Size

Complete | March 2004

Pier: 50m x 8m

Terminal: 13m x 4m

The Minatomirai Line runs from Yokohama Station to Motomachi-Chukagai Station. From March 2013, a through service to the Tokyo Metro Fukutoshin Line adds improved access to destinations in southwest Saitama Prefecture via Shibuya, Shinjuku and Ikebukuro.



Overview Start of work: 1992 Service started: February 1, 2004 Scope of operations 4.1km between Yokohama Station and Motomachi-Chukaga Station: all-underground line Operator Yokohama Minatomirai Railway Company

## Buses and Water Traffic

### Buses $\sim$ Comfortable bus services $\sim$

Shuttle buses are operated to directly connect the Minato Mirai 21 District to both Haneda Airport and Narita Airport. Within the district, AKAI KUTSU buses that travel around adjacent tourist spots are operated for a fare of 100 yen per adult and 50 yen per child in addition to multiple local bus lines. There is also parking for tourist buses at PACIFICO Yokohama and Yokohama Museum of Art.

### Water Traffic $\sim$ Convenient access by water $\sim$

The Minato Mirai 21 District is also accessible from the bay, with scheduled water bus and other services stopping at Minato Mirai Pukari-sanbashi Pier and other piers.

Routes Yokohama Station East Exit ←→ Minato Mirai Pukari-sanbashi Pier ←→ Pier Aka-Renga ←→ Yamashita Park Pier Unga Park ←→ Nippon-maru Memorial Park ←→ Osanbashi Pier Pier Zou-No-Hana ←→ Nippon-maru Memorial Park ←→ Unga Park

Operators The Port Service Co., Ltd., Keihin Ferry Boat Service Co., Ltd

### Minato Mirai Pukari-sanbashi Pier

Complete | November 1991

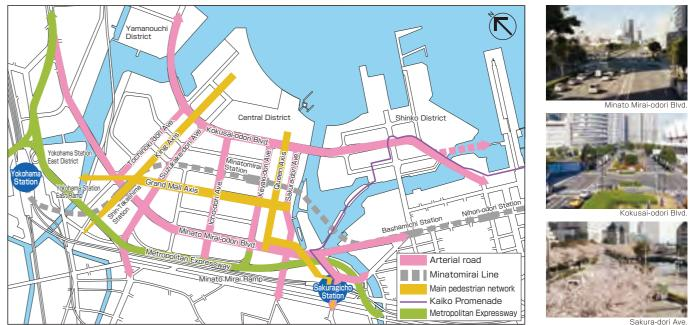
Size Piers: Two floating piers (with 4 berths), 70m and 50m long Terminal: A two-story steel-frame building with floor space of 500 m, this floating structure rises and falls about 2m twice daily with the tides





Pier Zou-No-Hana Complete | June 2009 Size Pier: Size Pier: 25m x 4.5m

### Arterial Roads



### A network of roads linking the district to outer areas

Two major arterial roads support the urban functions of Minato Mirai 21. Minato Mirai-odori Boulevard connects the district to Kanagawa Route 1 Yokohane Line. Kokusai-odori Boulevard is a split level (above and below ground) bayside road connecting the Shinko District and Yamanouchi District. Thoroughfares connecting these two major arterial roads are named for the different species of trees planted along each.

### Minato Mirai-odori Boulevard Full-scale April 2002 Total length 2.7km

## Kokusai-odori Boulevard Total length 2.2km

Width 40m (3 lanes each way)

Full-scale | March 2013 (Minato Mirai Tunnel opens) Width 46m (standard

## Pedestrian Network

The network is built around three main axes: the Queen Axis, which links the Landmark Tower Yokohama to PACIFICO Yokohama via an inner mall, and the King Axis which links Yokohama Station to Rinko Park. These two axes are connected by the intersecting Grand Mall Axis. The open square in front of Sakuragicho Station forms the main entrance point to the district, and also functions as an event space. The square is linked to the Queen Axis by a covered pedestrian walkway powered by rooftop solar panels. The Hamamirai Walk from Yokohama Station links via the Minatomirai Pedestrian Bridge to the King Axis and Grand Mall Axis





Sakuragicho Station Square Service started | March 2002 Area 17.200m

### Moving Walkway Service started | March 1989 Length: 230 m Size width: 12m

## Linking Minato Mirai 21 to Neighboring Districts

Pedestrian routes designed to link closely with neighboring districts include Yamashita Rinko Line Promenade, utilizing the elevated tracks of a former freight railway between Aka-Renga Park and Yamashita Park, Noge Chikamichi Passageway, an underground passage to Noge District, and Takashima 2-chome Pedestrian Bridge, crossing National Route 1 from King Axis to Takashima 2-chome.



Promenade

Service started | March 2002

Size

Length: 550m

width: 3.5 - 6m



Noge Chikamichi Passageway Service started | April 1999 Size Length: 102m width: 25m



### Other Arterial Roads Service started | March 2005

(Tochinoki-dori Avenue opens)



Hamamirai Walk Service started | July 2009 Size Length: 100 m. width: 12m



Minatomirai Pedestrian Bridge Service started | March 2010 Length: 70m, width: 8m (Block 66 - 54 deck) Size Length: 62m, width: 6m (Block 66 - 65 deck)

Length: 11m. width: 12 - 20m ock 66 side deck



Takashima 2-chome Pedestrian Bridge Service started | August 2008 Size Length: 80m, width: 6m

# Urban Development Embracing Water and Greenery

The Minato Mirai 21 District is being developed into an area that will invigorate the city and offer many opportunities for relaxation amidst its water and greenery. In addition to its cultural institutions, historical landmarks and amusement facilities, the amount of parks and green spaces continues to expand.

## Aka-Renga Park (Block 2) —

The green area of the historical Aka-Renga Park includes the renovated Aka-Renga Soko (Red Brick Warehouses), the remains of the old Yokohama Customs Office, and the platform of the former Yokohama Minato Station



Start of work | 1989 April 2002 Open Area 5.5ha

Aka-Renga Soko, the preserved platform of the former Yokohama Minato Facilities Station, ruins of the old Yokohama Customs Office, lawn space, parking, etc. Municipal government

## Shinko Central Square (Block 8) -

A large green space linking Aka-Renga Park and Kisha-michi Promenade, the square provides extensive onen views



### Open June 2005 Area 1.1ha Facilities Open space, etc. Developer | Municipal government

Start of work | 2001

### Kishamichi Promenade / Unga Park / Promenade (Block 17. etc.)

The promenade and park were created to take advantage of historical assets. such as old railway tracks.



		- ongo r and	
Start of work	1995	1998	2001
Open	July 1997	September 1999	May 2005
Area	1.0ha (length: 500m)	1.0ha	0.2ha (length: 275m, width: 10m)
Facilities	Garden path along former	Lawn space, water	Pedestrian way
	railway bed, truss bridge, etc.	square, etc.	
Developer	Municipal government	Municipal government	Municipal government

## Nippon-maru Memorial Park (Block 23)

The symbol of this green area is Sail Training Ship Nippon-maru. There is also a museum (see p.12) and observation towers, as well as an event arena, Sea Kayak Park and green spaces overlooking the waterfront. St

	-
tart of work	1984
pen (partly)	April 1985
Area	5.5ha
Facilities	Sail Training Ship Nippon-maru (length:
	97m, width: 13m, draft: 8m) Former First

Or

ft: 8m) Former First Dock of Yokohama Dock Co, Ltd., Yokohama Port Museum, lawn space, shops, restaurans, etc. Developer Municipal government

## Takashima-Chuo Park (Block 51) —

An oasis in the heart of the city, this multi-function park located at the center of the King Axis has lawns, an event space, playground facilities and mist fountain.



### Start of work | March 2006 July 2007 Open Area 1.4ha

Facilities Lawn space, event space, playground, mist fountain, emergency underground water tanks, etc

Developer Urban Renaissance Agency (independent administrative institution)

## Zou-no-hana Park (Block 3) –

Created to mark the 150th anniversary of the opening of the Port, this green space offers fine views over the waterfront and historic features such as the restored 19th century breakwaters.



Start of work 1 2006 Open June 2009

3.8ha Area

Rest houses (Zou-No-Hana Terrace), lawn space, terraced embankments,breakwaters, etc Facilities Developer Municipal government

## CUPNOODLES MUSEUM PARK (Block 10)

CUPNOODLES MUSEUM PARK forms a pair with Rinko Park, with grassy spaces and embankments from which to enjoy the outlook over the water



Start of work I 1998 April 2001 Open Area 2ha

Lawn space, terraced embankments, emergency underground water tanks, etc. Facilities Developer Municipal government

## Binko Park (Block 19)

Following the curve of the waterfront this park is the largest green space in the district. A wide open lawn offers panoramic views of Yokohama Port and is ideal for holding events.



Start of work | 1988 March 1989 Open (partly) Area 9.3ha

Facilities Lawn space, terraced embankments, tidal basin, parking lots, efreshment/newsstand emergency underground water tanks, etc Developer | Municipal government

## Grand Mall Park (Block 35, etc.) —

This park on the Grand Mall Axis is a large open space created by the use

of water, greenery and light, and featuring public art exhibits. It will be renovated in the 2015-16 FY to add new amenities made possible by the ongoing development of the district.



Start of work | 1987 November 1999 Open

2.3ha(Total length: 700m, width: 25m standard, 55m maximum) Δrea Facilities Facilities Circular Square, Yovo square, Art square, Cross Patio, Emergency

Underground water tanks, etc. Developer | Municipal government, Urban Renaissance Agency (independent administrative institution)

## Takashima Suisaisen Park / Waterside Promenade (Block 64, etc.)

A spacious waterside park with delightful open views over the mouth of the Katabira-gawa River, it includes the Waterside Promenade that links Minato Mirai-odori Blvd. to Route 1.

1.3ha

Lawn space, terraced embankments, tidal basin, etc. Urban Renaissance Agency (independent Urban Renaissance Agency

Waterside Promenade March 2006 July 2009

## 0.2ha (length: 330m, width: 6m) Pedestrian Walkway, etc. (independent administrative institution

# A Multipurpose Complex and a Great Place for Business

In the Minato Mirai 21 district, a new city center combining cutting-edge business, commerce and culture is currently taking shape.



December 1988

projection system

December 1988

August 1991

70 000ml

July 1991

30.000m

## PACIFICO Yokohama (Pacific Convention Plaza Yokohama) (Blocks 18, 22)

PACIFICO Yokohama houses the National Convention Hall of Yokohama, eastern Japan's only dedicated nationally-operated international conference facility. The complex also includes a Conference Center, Exhibition Hall, hotel and other facilities, making it a full-featured convention complex.

### Site area | 51,000m Floor space 167,700m

### National Convention Hall of Yokohama

- Start of work | September 1991 Open April 1994 Floor space 16 700m² Structure 7 stories (1 basement) Large National Hall (seating up to 5.002). Marine Lobby, etc. Facilities Equipment System for simultaneous interpretation in eight languages. large projection system
- Ministry of Land, Infrastructure, Transport and Tourism Developers

### Pacific Convention Plaza Yokohama Corp.

### Exhibition Hall Start of work | November 1989 October 1991, Expansion: July 2001 Open Floor space 51 000m Structure 4 stories (2 basements) Ceiling height: Exhibition Hall 13-19m, Annex Hall 5.4-6.7m Exhibition space 20.000m (Exhibition Hall only) Facilities Exhibition Hall (pillar-free construction). Annex Hall, restaurants, etc. Equipment Heating and air-conditioning, lighting, sound and projection equipment

Pacific Convention Plaza Yokohama Corn Developer

### Operator Pacific Convention Plaza Yokohama Corp. InterContinental Hotels & Resorts

## Queen's Square Yokohama (Block 24)

Queen's Square Yokohama is a fullfeatured complex offering diverse urban functions. The Queen Axis pedestrian walkway passes through a space in the building.



Start of work | February 1994 July 1997 (hotel: August 1997) Open Site area 44.400ml 496.000ml Floor space

Structure Tower A: 36 stories (5 basements), 172m Tower B: 28 stories (5 basements), 138m Tower C: 21 stories (5 basements), 109m Hotel tower: 25 stories (5 basements), 105m

Towers A, B and C: offices, pedestrian malls, galleries, shops, restaurants, Facilities Yokohama Minato Mirai Hall, etc.

Hotel tower: Yokohama Bay Hotel Tokyu (480 guest rooms), restaurants, etc Developers Sumitomo Mitsui Trust Bank, I td. Mitsubishi Estate Co., I td., JGC Corp., Municipal governmen

### Yokohama Minato Mirai Hall

Yokohama's first large-scale concert hall dedicated to classical music.

Start of work	February 1994
Open	June 1998 (Small Hall: February 1998)
Floor space	18,600m <sup>2</sup>
Structure	7 stories (1 basement), 41m
Facilities	Main Hall: 2,020 seats, Small Hall: 440 seats
	Reception room, rehearsal room, practice room, etc.
Developer	Municipal government
Operator	Consortium: Yokohama Arts Foundation, Tokyu Group, Tokyo Butai Showmei Co., Ltd.

## Yokohama Port Museum (Block 23)

"Living History of The Port of Yokohama" is the theme of the exhibits, which provide an informative and entertaining look at the operation and role of this major port. Special exhibitions relating to the sea and ships are also held.



Start of work | 1987 Open

Facilities Museum Developer Municipal government

Takashima Suisaisen Park Start of work | October 2010 Open May 2011 Area

Facilities Developer administrative institution)



### Conference Center

### 7 stories (1 basement)

Main Hall: 1.000 seats, conference rooms, restaurants, etc. System for simultaneous interpretation in eight languages.

Pacific Convention Plaza Yokohama Corp

### InterContinental Yokohama Grand

31 stories (1 basement), 140m

594 guest rooms, banquet halls, restaurants, etc

Pacific Convention Plaza Yokohama Corn





### Yokohama International **Organizations** Center

The Yokohama International Organizations Center serves many international organizations

- International Tropical Timber Organization (ITTO) Japan Office of the United Nations World Food Programme (WFP)
- · Food and Agriculture Organization of the United Nations Liaison Office in Japan (FAO)
- The Regional Network of Local Authorities for the Management of Human Settlements (CITYNET) Yokohama Project Office
- ·Inter-University Center for Japanese Language Studies (IUC)



The Landmark Tower Yokohama is the tallest building in Eastern Japan and dominates the Minato Mirai 21 skyline. The shopping mall forms part of the Queen Axis.

Start of work	March 1990
Open	July 1993 (hotel: September 1993)
Site area	38,000m <sup>4</sup>
Floor space	393,000m
Structure	High-rise block: 70 stories (3 basements), 296m
	Low-rise block: 5 stories (7 stories in one section) and 4 basements
Facilities	High-rise block: offices, Yokohama Royal Park Hotel (603 guest rooms),
	observation lounge/Sky Garden, etc.
	Low-rise block: Shops, Landmark Hall (500 seats), Dock Yard Garden, etc.
Developers	Mitsubishi Estate Co., Ltd.
Dock Yard Garden	

A stone commercial dock completed in 1896 was disassembled and restored here as an open-air leisure space.

Open	July 1993
Structure	2 basements (depth: 10m, length: 100m, width: 14m)
	Outdoor event space
Developer	Mitsubishi Estate Co., Ltd.

## Cross Gate (Block 26)

Cross Gate is an integrated commercial complex located just outside Sakuragicho Station. It contains the area's first hotel catering mainly to the routine business traveler

Start of work	
Open	October 2000
Site area	3,300m²
Floor space	37,000m²
Structure	25 stories (2 basements), 100m
Facilities	Offices, shops, Yokohama Sakuragicho
	Washington Hotel (553 guest rooms), etc.
Developer	ORIX JREIT Inc.



March 1989 \*Pre-renovation, this facility was known as the Yokohama Maritime Museum Area 7.200m<sup>1</sup>

## Yokohama Sakuragi Post Office (Block 27)

The original Sakuragi Post Office building opened in 1870, just a year after Japan's postal system was established. This post office is heir to that historical legacy.

Start of work	April 1996
Open	April 1997
Site area	1,100 m <sup>2</sup>
Floor space	6,700 m²
Structure	7 stories, 34m
Facilities	Post office
Developer	Japan Post Co.,Lt

## **TOC Minatomirai** (Block 28)

This commercial complex facing onto the Sakuragicho Station Square contains a shopping zone, hotel, cinemas and offices, and is linked to the network of moving walkways and pedestrian decks.

Start of work | September 2007 Open March 2010

Site area 10,800 m<sup>2</sup> Floor space 105,900 m<sup>2</sup>

Structure



Shops, New Otani Inn Yokohama (240 guest rooms), offices, cinema complex, etc. Facilities Developer TOC CO Ltd

## Bank of Yokohama Head Office Building (Block 30)

The head office of the Bank of Yokohama is ready to respond to business diversification. Otent of work | December 1000

Start OF WORK	December 1330
Open	September 1993
Site area	8,000 m²
Floor space	86,000 m
Structure	High-rise block: 28 stories (3 basements), 152m
	Low-rise block: 4 stories
Facilities	High-rise block: offices, shops, etc.
	Low-rise block: Hamagin Hall Via Mare
	(500 seats), etc.
Developer	The Bank of Yokohama, Ltd.

## Minato Mirai 21 Clean Center (Block 31)

Waste from various buildings is transported by air-powered collection ducts to this waste collection center

Start of work	April 1988
Open	May 1991
Site area	2,000 m²
Floor space	6,700 m²
Structure	7 stories (1 basement), 40m
Facilities	Collection point for waste disposal via
	ducts
Developer	Municipal government



## Kanagawa Prefectural Police Minatomirai Koban (Block 32)

This is the area's policing base. A security command station during international conferences and major events.

art of work	November 1998
Open	March 2000
Site area	600 m <sup>2</sup>
loor space	1.400 m <sup>2</sup>
Structure	1,400 m 4 stories (2 basements), 20m

- Facilities Police station, etc. Developer Kanagawa Prefectural Government



## **FUJISOFT Building** (Block 27)

The headquarters building of FUJISOFT Inc., is distinguished by a different design for the office space on each floor.



## Kenminkyosai Plaza Building (Block 29)

Kanagawa Kenminkvosai Consumer Cooperative brought together under one roof its head office, a wedding facility, hall and other facilities for members. It is linked to the network of moving walkways and pedestrian decks.

Start of work | May 2002

Site area

Site area

Floor space

Structure

Facilities

Open

Site area

Structure

Facilities

Floor space

Open March 2004

1.600 m<sup>2</sup>

16,000 m<sup>°</sup>



Structure Offices, Kenmin Kyosai MIRAI HALL (300 seats), wedding chapel, etc. Facilities Developer Kanagawa Kenminkyosai Consumer Cooperative

## Nisseki Yokohama Building (Block 30)

This office building, which includes a hall and service station, was designed to meet the highest standards for functionality, comfort and safety.



Developer

30 stories (2 basements), 133m

## **Keivu Hospital** (Block 32)

This is the sole general hospital in the district.

75,000 m<sup>2</sup>



## MM21 District Block 32 Project (provisional name) (Block 32)

This is a large-scale office building planned on Kokusai-odori (Planned) securing a floor space of over

2,644m per floor, the building will have an environment preferable for attracting large corporations.

Start of work	2015(scheduled)
Open	2017(scheduled)
Site area	7.000 m <sup>2</sup>
Floor space	55,000 m²
Structure	14 stories, 71m
Facilities	Offices, shops, etc.
Developer	Tokyu Land Corporati



14 stories (2 basements), 70m

Offices, shops, Nisseki Yokohama Hall (400

seats), conference rooms, gas station, etc. JX Nippon Oil & Energy Corp., JX Nippon Real Estate Corp.

Start of work | February 1993 January 1996 8 000 m<sup>2</sup> Floor space 34.500 m 13 stories (3 basements), 60m Clinic facilities (410 beds), restaurant, shops, etc. Developer | Kanagawa Keiyu Foundation

Boulevard. By adopting a quake-resistant structure and



Developer

## Minato Mirai Business Square (Block 33)

This office building is directly connected to Minatomirai Station by an underground passageway.

ts), 60m	
ire Insurance Co., Ltd.	

## Minatomirai Center Building (Block 33)

On Keyaki-dori Avenue, this office building has direct access to Minatomirai Station. The first floor opens onto a wide square (CASBEE Yokohama Rank S)

Tokio Marine & Nichido F

Facilities Offices shops etc.

Start of work | September 2007 Open June 2010 Site area 10 100 m<sup>2</sup> Floor space 95.200 m Structure 21 stories (2 basements), 100m Facilities Offices, shops, etc. Developer ODK Special Purpose Company, Ltd.



## Yokohama Museum of Art (Block 36)

A comprehensive art museum featuring modern and contemporary art. It allows visitors to view

create and learn from art.



Start of work | December 1985 Open November 1989 Site area 19 800 m Structure 8 stories, 45m

Yokohama Arts Foundation-Sotetsu Agency-Mitsubishi Estate Building Management JV Operators

Facilities Exhibition rooms, lecture hall (240 seats), museum shop, art library, atelier, etc.

## Yokohama Media Tower (Block 41)

NTT DoCoMo's telecommunications functions are concentrated in this building. The wireless control room for Yokohama city's disaster prevention system is also located here.

Start of work | May 1997 Open May 1999 (Telecommunications tower: October 1999) Site area 6 500 m<sup>2</sup> Floor space 53.000 m Structure 22 stories (2 basements) 105m (253m from

ground level to top of telecommunications tower)

Facilities Offices, info-communications facilities, shops, etc. Developer NTT Facilities, Inc., NTT DoCoMo, Inc.

## MM Grand Central Tower (Block 42)

This high-rise office building also contains numerous shops, and has a large, outdoor plaza, enhanced by greenery and water features. The building's many environmental initiatives include solar panels, an electric vehicle charging station, and wall greenery. (CASBEE Yokohama Rank S)

Start of work	January 2009
Open	January 2012
Site area	13.000 m2
Floor space	114,500 m2
Structure	26 stories (2 basements), 120m
Facilities	Offices, shops, etc.
Developer	Sumitomo Mitsui Trust Bank, Ltd.







## Central District

## MM Park Building (Block 33) -

This office building offers supreme convenience with a direct connection to Minatomirai Station

Start of work | May 2006 Open Site area Floor space Structure Developer

December 2007 6.800 m<sup>2</sup> 52,000 m<sup>2</sup> 16 stories (1 basement) 72m Facilities Offices shops etc. Japan Real Estate Investment Corporation



## MARK IS minatomirai (Block 34) —

Situated in a key location beside the Yokohama Museum of Art and Grand Mall Park, this commercial and shopping facility also includes a nursery

school. With a direct underground connection to Minatomirai Station, it greatly adds to the convenience and liveliness of the district.

Start of work | May 2011 Open Site area Floor space Structure Facilities Developer

June 2013 18 000 m<sup>2</sup> 116.000 m<sup>2</sup> 6 stories (4 basements), 37 m Shops, nursery school, etc. MM Development TMK (Mitsubishi Estate Co. Ltd.)



## Mitsubishi Juko Yokohama Building (Block 37)

An office building for use by Mitsubishi Heavy Industries. Ltd. and tenants. It includes the Mitsubishi Minato Mirai Industrial Museum, a facility to promote science education.

Start of work | April 1992 Site area Floor space Structure Facilities

Open June 1994 10.000 m<sup>2</sup> 110,900 m<sup>2</sup> 33 stories (2 basements), 152m Offices, shops, Mitsubishi Minato Mira Industrial Museum. etc Developer Mitsubishi Heavy Industries, Ltd



## **Leaf Minatomirai** (Block 42)

Commercial facilities with space primarily for furniture and interior showrooms. The first floor atrium is a community space.

Start of work | April 2002 Site area Floor space Structure Facilities Developer

Open April 2004 5 500 m² 47.700 m<sup>2</sup> 12 stories (4 basements), 70m Showrooms, shops. Mizuho Trust & Banking Co.,Ltd. Hulic Co., Ltd.



## PRYME GALLERY MINATOMIRAI (Block 43)

Facing onto Minatomirai Odori Boulevard, this commercial facility includes an automobile showroom and large furniture and men's apparel stores.

Start of work | June 2013 Open Site area Floor space Facilities

April 2014 7.800 m<sup>2</sup> 12 000 m<sup>4</sup> Structure 2 stories, 12m Showroom, shops, etc Developer | Okada Building Inc







## ARUKAEFU (Block 44) -

A commercial complex with food stores, home center and other retailers serving everyday and lifestyle requirements

Start of work	October 2002
Open	April 2003
Site area	19,200 m²
Floor space	13,100 m²
Structure	2 stories
Facilities	Shops, restaurants, etc.
Developer	Yokohama Urban Future Create Co., Ltd.

## **Yokohama Blue Avenue** (Block 46)

This office building on Minato Mirai-odori Boulevard includes a leafy Square and other eco-conscious features.

of work	September 2007
Open	December 2009
ite area	5,500 m²
or space	52,000 m²
tructure	17 stories (2 basements), 85m
acilities	Offices, shops, etc.
eveloper	Mizuho Trust & Banking Co., Ltd.

## Vokohama Nomura Building (Block 46)

A quake-resistant structure, cogeneration system, etc. will be adopted to realize an office building with superior BCP

performance. By accommodating retail stores in lower floors, the building will create a vibrant atmosphere

- Start of work | March 2015 Complete January 2017 (scheduled) Site area 9,000 m
- Floor space 82.000 m
- Structure 17 stories, 89m

Start

Floc

St

E

De

- Offices, shops, etc. Facilities Developer Nomura Beal Estate Development Co. Ltd.

## Shincron Head Office / The Annex (Block 49)

The Annex has been completed next to the Head Office building which opened in 2008. By adopting a mid-story isolation structure, it has enhanced durability against disasters. In addition to the introduction of a clean room, a licensed nursery school has been established.

### Start of work | February 2013(The Annex) Complete October 2014(The Annex) (nursery school : July 2014) Site area 3,000 m (Head Office & the Annex)

- 14,000 m (Head Office & the Annex) Floor space Structure 7 stories (1 basement), 40m(The Annex)
- Offices, nursery school, etc. (The Annex) Facilities
- Developer Shincron Co., Ltd.



## **Global Learning Center** (Block 45)

Facing Grand Mall Park, this facility will house a global human resources training institute and retail stores.

January 2015

7.600 m<sup>2</sup> Floor space 35.700 m Structure 8 stories, 42m

Start of work | October 2013

Complete Site area

Facilities

Developer

	100	200	S. 10
	10		
	12	-	220
	/	-	-
	-	-	00
- 1		- 12	30
	1.10		
	 100	10.00	A

## **YOKOHAMA i-MARK PLACE** (Block 46)

Overlooking Grand Mall Park, this is one of Japan's largest office buildings by floor area. The building's facilities has minimum environmental load and BCP. with a base-isolated quake-resistant structure and dedicated emergency power supplies for tenants.

Training institute, shops, etc.

Mitsubishi Estate Co.,Ltd.

The Bank of Tokyo-Mitsubishi UFJ, Ltd.,

Start of work | December 2012 Open May 2014 11,500 m<sup>2</sup> Site area Floor space 97.200 m<sup>2</sup> Structure 14 stories, 65 m Facilities Offices, shops, etc. Developer MM21-46 Special Purpose Company



## Yokohama Anpanman Children's Museum & Mall (Block 48)

A museum dedicated to the popular children's character Anpanman.



Floor space 6.200 m Structure 3 stories, 20m Galleries, shops, etc. Facilities Developer ACM Co. Ltd.

## MM21 District Block 55-2 Development Project (provisional name) (Block 55-2)

YOKOHAMA COLLEGE of DENTAL TECHNOLOGY is (Planned) planning to construct a new school building as their 50th anniversary project. In addition to school facilities, it will also accommodate an affiliated dental clinic, galleries,

commercial facilities and so on.

Start of work | June 2015 (scheduled) July 2016 (scheduled) Complete 3.600 m<sup>2</sup> Site area 11.000 m<sup>1</sup> Floor space Structure 3 stories, 33m School, dental clinic, gallery, shops, etc. Facilities YOKOHAMA COLLEGE of DENTAL TECHNOLOGY Developer



when complete

## OK Minatomirai Head Office Building (provisional name) (Block 59(A)) / MM Block 59 Division B Development Project (provisional name) (Block 59(B))

Designed to take full advantage of its prime waterfront site, this development will include a major supermarket and company Under headquarters building (Division A) and condominium type residential housing, a hotel and commercial facilities (Division B).

OK Minatomirai Head Office Building (provisional name) Start of work | December 2014 January 2016 (scheduled) Complete Site area 6.900 m Floor space 51.400 m 11 stories, 44m Structure Facilities Offices, shops. Developer OK Corporation



### MM Block 59 Division B Development Project (provisional name) Start of work | January 2015

esidential, hotel, shops

Okada Building Inc

March 2017 (scheduled Complete Site area 9,100 m Floor space 61.600 m<sup>2</sup>

Structure

Facilities

Developer



## Keihin Port Office, Kanto Regional Development Bureau, (Block 59) Ministry of Land, Infrastructure, Transport and Tourism (Block 59)

The office manages Keihin Port(Yokohama and Kawasaki Districts) and Yokosuka Port. These ports have a strong impact on everyday life in the Kanto region. The office carries out port maintenance on behalf of the government.

Start of work	March 2006	
Open	February 2007	
Site area	4.000 m²	
Floor space	2,000 m²	1200
Structure	4 stories, 16m	and the second s
Facilities	Offices, etc.	and it was not a first of the
Developer	Urban Renaissance Agency (independent administrative institution),	and the second s
	Ministry of Land, Infrastructure, Transport and Tourism	the second se

## Marinos Town (Block 61) -

A base for the Yokohama F-Marinos professional soccer club



Start of work | April 2005 Open January 2007 Site area 45.600 m<sup>2</sup> Floor space 7.200 m<sup>2</sup> Structure

Facilities

3 stories, 12m Soccer grounds (two natural turf and two artificial turf). spectator stand (2.020 seats) clubbouse offices shops etc.

Developer Nissan Group (Nissan Motor Co., Ltd., YOKOHAMA MABINOS LTD.)

## Nissan Motor Co., Ltd., Global Headquarters (Block 66)

This building houses the head offices of Nissan Motor Co., Ltd., galleries

and other facilities. A pedestrian space passing through the building links the "Hamamirai Walk" with the "Minatomirai Pedestrian Bridge". (CASBEE Yokohama Rank S)

Start of work | January 2007 Open August 2009 Site area 10.000 m Floor space 92.300 m Structure | 22 stories (2 basements), 100m Facilities Offices, galleries, etc. Developer | Nissan Motor Co., Ltd.



### High-rise urban residential accommodation (Blocks 32, 39, 40, 41, 50, 59) -M. M. TOWERS (Block 39) M. M. TOWERS FORESIS (Block 40) M. M. MID SQUARE (Block 41)

Start of work | September 2000 Complete October 2003 Site area 16.300 m Floor space 116.200 m<sup>2</sup> Three towers, 30 stories (1 basement), 100m Structure Condominiums (total units: 862), shops, etc. Facilities Developer Mitsubishi Estate Co., Ltd., Maeda Corporation

### Brillia Grande Minatomirai (Block 50)

Start of work | February 2005 Complete November 2007 Site area 8.000 m Floor space 73.700 m<sup>2</sup> Structure Two towers, 30 stories (1 basement), 100 m Facilities Condominiums (total units: 555), shops, screening rooms, etc. Developer Co-op Tokyo Jyutaku kyokyu Center, etc.

### BLANZ TOWER Minatomirai (Block 32) Under Instruction

### Start of work | October 2014 January 2017 (scheduled) Complete Site area 3.000 m Floor space 26.500 m Structure | 29 stories (1 basement), 100m Facilities Condominiums (total units: 228), shops, etc. Developer Tokyu Land Corporation

### August 2005 November 2007 5 000 m<sup>2</sup> 45.600 m<sup>2</sup> 29 stories (1 basement), 100m Rental apartments (total units: 412), shops, etc. DH Kaihatsu Minatomirai Co., Ltd.

November 2004

February 2008

20 600 m<sup>4</sup>

155.100 m<sup>2</sup>

# Under onstructio

January 2015 March 2017 (scheduled) 9,100 m (including hotel, shops, etc.) 27 stories (1 basement), 97m





## Central District

## Yokohama Minatomirai Sports Park (Block 60)

A citizens sports park with artificial-turf surfaces, perfect for such sports as soccer and futsal.

Start of work	November 2005
Open	July 2006
Site area	15,000 m²
Floor space	800 m <sup>2</sup>
Structure	2 stories, 10m
Facilities	Artificial turf ground, clubhouse, etc
Operator	Yokohama Sports Association



## **FUJI XEBOX R&D SQUARE** (Block 65)

An urban research and development facility that supports the functions of Fuji Xerox Co., Ltd.'s head office.

Site area Floor space Structure

Start of work | March 2008 Open April 2010 15.000 m<sup>2</sup> 135.300 m<sup>2</sup> 20 stories (1 basement), 100m Facilities Research and development facility Developer Euli Xerox Co. Ltd.



## YOKOHAMA MITSUI BUILDING (Block 67

This high-rise office building has commercial facilities on the lower floors and includes the HARA MODEL RAILWAY MUSEUM. An open square forms part of the Waterside Promenade. (CASBEE Yokohama Rank S)

Start of work | October 2009 Open March 2012 Site area 7.800 m<sup>2</sup> Floor space 90.200 m 30 stories (2 basements), 153m Structure Facilities Offices, model railway museum, shops, etc. Mitsui Fudosan Co., Ltd.



Two towers, 30 stories (1 basement), 100m Condominiums (total units: 1.206) Mitsubishi Estate Co., Ltd., Tokyu Corp., Mitsubishi Logistics Corp. May 2005 June 2007 10 000 m<sup>4</sup> 82.000 m<sup>4</sup> 31 stories (1 basement), 100m Condominiums (total units: 650), shops, nursery school, etc LAND Co., Ltd., ORIX Real Estate Corporation Tokyu Land Corporation, MITSUI & CO., LTD

### Pacific Royal Court Minatomirai (Block 50)

February 2006 June 2008 5 000 m<sup>4</sup> 45.900 m<sup>2</sup> 29 stories (1 basement), 100m Rental apartments (total units: 415), shops, etc PD Minatomirai Special Purpose Company Ltd.

### BLUE HARBOR TOWER Minatomirai (Block 59-B)

61,600 m (including hotel, shops, etc.) Condominiums (total units: 355), shops, etc. Okada Building Inc. (Condominium seller: KINTETSU REAL ESTATE CO., Ltd., Mitsui Fudosan Residential Co., Ltd.)

## Yokohama Station East District

Yokohama Sky

February 1994

7.600 m2

102.000m<sup>\*</sup>

September 1996



## Yokohama Shintoshi Building / Yokohama Sky (Block 68)

Yokohama Shintoshi Building, a multipurpose facility, offers various cultural and commercial enterprises, including department stores. Yokohama City Air Terminal (YCAT), located in Yokohama Sky, provides direct access to Haneda and Narita airports.

### Yokohama Shintoshi Building

- Start of work | October 1983 Open September 1985
- Site area 18.000m<sup>4</sup> 185.000m<sup>4</sup>
- Floor space Structure
- 10 stories (3 basements) . 55m Facilities Commercial facilities (Sogo Department Store) , Shintoshi Hall (994 seats) , cultural facilities, bus terminal, etc.

### Yokohama Shintoshi Center Inc., Yokohama Sky Building Co., Ltd.



Yokohama Sky Building Co., Ltd., Yokohama Shintoshi Center In

Shinko District





# Yokohama Marine Disaster Prevention Complex (Block 1) -

This facility responds to marine disasters in Tokyo Bay and throughout the Kantoregion. It also serves as a base for rescue work and other emergency activities after a marine disaster. The Japan Coast Guard Museum is also located adjacent.

Start of work	1991
Open	Land facilities: April 1995
	Marine facilities: March 1996
Site area	27,000m²
Floor space	13,300m <sup>1</sup>
Structure	4 stories (1 basement)
Facilities	Offices, training facilities, maritime facilities, Japan Coast Guard Museum Yokohama, etc.
Developer	Japan Coast Guard



## Aka-Renga Soko (Block 2)

The historic Aka-Renga Soko (Red Brick Warehouses) now contain a cultural and retail complex. The concept: "a space for creating culture with a bustling port atmosphere

Renovation initiated Open Site area Developer	June 1994 April 2002 14,000m Municipal government	
Warehous	Warehou	
(cultural)	(commer	

Structure 3 stories, 18m Constructed 1908-1913 Facilities Multipurpose hall, multipurpose space, shops, etc. Yokohama Art and Culture Operato Foundation





## MM21 Shinko District Block 4 Development (Provisional name) (Block 4)

This is a development project for lifestyle-proposing commercial facilities to be created in separated low-rise buildings on a waterfront site and will certainly add a new appeal to the Minato Mirai 21 District.

Start of work	October 2014
Complete	February 2016 (scheduled)
Site area	7.100m²
Floor space	13,400m²
Structure	2 stories (partially 5 stories) (1 basement) , 20m
Facilities	shops, etc.
Developer	Mitsubishi Corporation Urbar
	Development, Inc.



## JICA Yokohama (Block 11-1)

The Kanagawa Prefecture office of the Japan International Cooperation Agency (JICA), which handles official development assistance.

### Start of work November 2000 December 2002 Open Site area 4.500m<sup>2</sup> 16 000m<sup>4</sup>

Floor space Structure 8 stories (1 basement), 36m

JICA Plaza, training/lodging facilities (108 rooms), libraries, Library o Facilities Emigration, etc.

Develope Japan International Cooperation Agency (JICA) (independent administrative institution)

## **Cupnoodles Museum** (Block 11-2)

A hands-on cuisine museum celebrates the importance of invention and discovery and the entrepreneurial

mind. Its facilities feature a wide variety of exhibits about instant ramen, and even a hands-on kitchen.

Start of work | November 2010 Open September 2011 Site area 4.000m<sup>4</sup> Floor space 10.000m<sup>2</sup> 5 stories (1 basement), 26 m Structure Facilities



Exhibitions, hands-on attractions, dining facilities, museum shop, etc. Developers Ando Foundation, Nissin Foods Holdings

## THE GRAND ORIENTAL MINATOMIRAL (Block 11-2)

A wedding hall with banqueting facilities overlooking Yokohama Bay. The complex includes a wedding chapel-cum-mini concert hall, cafe and restaurant.



Start of work November 2012 November 2013 Open Site area 4.000m<sup>4</sup> Floor space 7,200m² Structure 6 stories 31m Facilities Wedding hall cafe restaurant etc. Developers Bridal Produce Co., Ltd. Bridal Produce YOKOHAMA Co., Ltd.

## Yokohama World Porters (Blocks 12.14)

A commercial facility including a cinema complex it also houses the Yokohama World Business Support Center



September 1999 Open Site area 20 000ml Floor space 100 400m²

6 stories (1 basement), parking block (9 stories), 45m Structure

Facilities Wholesale and retail outlets, cinema complex, offices, conference rooms, etc Developers Yokohama Import Mart Inc.

## Yokohama Cosmo World (Block 15. etc.)

One of the world's largest Ferris wheels also functions as a clock. It is the symbol of this amusement park.

22 700m²

Start of work | October 1997 Open March 1999

Amusement park, shops, etc.



Developers Senvo Kogvo Co., I td.

## Invitation to MINATOMIRAI 21

Following are also for your reference.

"Invitation to MINATOMIRAI 21", a brochure for developer recruitment providing an overview of the Minato Mirai area including its safe and high level urban infrastructure, variety of transportation access and support systems for enterprises entering this area.

"Invitation to MINATOMIRAI 21 A Safe and Comfortable City for International Companies", a brochure to attract international companies providing various information including medical institutions with foreign language service and educational facilities for children teaching in foreign language.

URL http://www.city.yokohama.lg.jp/toshi/mm21/pdf/invitation.pdf http://www.city.yokohama.lg.jp/toshi/mm21/pdf/invitation2.pdf



Start of work | December 1997

Site area

Facilities







## Audi Minato Mirai (Block 11-2) —

Audi's flagship showroom is one of the largest showrooms in Japan. designed to promote the company's corporate identity. The facility includes a cafe and Audi shop.

Open Facilities

Start of work | October 2012 August 2013 Site area 4.500m Floor space 5.600m Structure 4 stories, 20 m



Showroom, maintenance workshop, cafe, Audi shop, training facility, etc. Developers Audi Japan Sales K.K., Audi Japan K.K.

## Yokohama Minatomirai Manyo Club (Block 11-3)

A spa and leisure complex offering panoramic views of the Port of Yokohama.

Open Site area Floor space Facilities

Start of work | March 2004 June 2005 4.100m<sup>4</sup> 20,600m<sup>4</sup> Structure 8 stories 31m Public baths, open air baths, relaxation space, banquet hall, about 60 guest rooms, etc Developers Manvo Club Co., I td.



Yokohama International Seamen's Center "Navios Yokohama" (Block 13)

A facility accommodating ships' crews and marine workers. A cut out section of the building allows views of the Aka-Renga Soko old warehouse area from the Kishamichi Promenade.

Site area Floor space Structure Facilities Developers

Start of work | December 1997 Open October 1999 4,300m<sup>2</sup> 11.700m<sup>4</sup> 10 stories (1 basement), 44m 135 guest rooms, restaurants, conference rooms, etc

Janan Seamen's Welfare Association



## ANNIVERSAIRE MINATOMIRAL YOKOHAMA (Block 16)

With two chapels and seven party rooms, this wedding hall offers sweeping views over Minato Mirai. Facing onto the promenade, it also features cafes and other facilities open to the public.

Start of work Open Site area Floor space Structure Facilities Developers

September 2012 February 2014 18 000m 15.500m<sup>4</sup> 5 stories, 31m wedding hall, cafe, etc Anniversaire Co., Ltd.









Brochure to attract into

# History of Minato Mirai 21

### 1965

Feb. · City of Yokohama announces Redevelopment Plan, one of six major projects.

### 1978

Nov. · Planning and Investigatory Committee for the Overall Improvement of Yokohama Coastal City Center established. Chairman: Yoshinosuke Yasoshima.

### 1979

 $\operatorname{Dec.}\nolimits\cdot\operatorname{Planning}$  and Investigatory Committee reports its basic plan.

### 1980

Mar. • Decision made to relocate Mitsubishi Heavy Industries, Ltd.'s Yokohama shipyard.

### 1981

- July · Interim report on the Master Plan for the Overall Improvement of Yokohama Coastal City Center announced.
- Project Promotion Committee headquarters established. Oct. · Project officially named Minato Mirai 21.

### 1983

- Feb. · Urban plan including land readjustment adopted.
- Mar. · Mitsubishi Heavy Industries, Ltd.'s Yokohama shipyard relocated.
- Aug. · Decision made to bring sailing ship Nippon-maru to Yokohama.
- Nov. Transport Minister authorizes public water land reclamation. • Construction Minister authorizes land readjustment for 35.1 ha.
- Work begins on Yokohama Minato Mirai 21 project.

### 1964

- Feb.  $\cdot$  Cornerstone-laying ceremony for Minato Mirai 21 land reclamation.
- July · Yokohama Minato Mirai 21 Corporation established (dissolved March 2009).

### 1985

- Apr. · Part of Nippon-maru Memorial Park opens. · Sailing ship Nippon-maru opens to public.
- Sep. · Yokohama Shintoshi Building opens (work initiated: 1983). 1986
- Oct. · Minato Mirai 21 District Heating and Cooling Co., Ltd. established.

### 1987

June · Pacific Convention Plaza Yokohama Corporation established. Aug. · Completion of reclamation in Central District Construction Zone No.1 (43 ha) authorized.

### 1988

- Apr. Part of land specified under Minato Mirai 21 Central District land readjustment plan (63.4 ha) provisionally allocated.
- July · Minato Mirai 21 Basic Agreement on Town Development concluded.

### 1989

- Feb. · Sakuragicho Station Square opens.
- Mar. · Minato Mirai 21 District Heating and Cooling Center plant completed. · Moving walkway completed.
  - Yokohama Exotic Showcase (YES '89) held (through October).
    Yokohama Maritime Museum (now Yokohama Port Museum) opens.
  - · Part of Rinko Park opens.

A view of the Minato Mirai 21 District prior to the

- · Bijutsunohiroba (Art Square) opens.
- · Yokohama Minatomirai Railway Company established.
- May · Decision made to use "Minato Mirai" for all street and home addresses in Minato Mirai 21 Central District.
- Oct. · Urban plan for Minato Mirai 21 Central District adopted.
- Nov. · Yokohama Museum of Art opens (work initiated: 1985).

### 1990

19

Apr. · Yokohama Minatomirai Railway Company licensed to operate Minatomirai Line.

1983

### 1991

- July · PACIFICO Yokohama (Pacific Convention Plaza Yokohama) completed (work initiated; 1989).
- Aug. Inter Continental Yokohama Grand opens (work initiated: 1988). International Tropical Timber Organization (ITTO) locates its headquarters in PACIFICO Yokohama.
- Oct. · PACIFICO Yokohama Exhibition Hall completed (work initiated: 1989).
- Nov. · Minato Mirai Pukari-sanbashi Pier completed (work initiated: 1991).
  · World Teleport Association's 7th general meeting (Teleport Yokohama '91) held.

### 1992

- Feb. The Regional Network of Local Authorities for the Management of Human Settlement (CITYNET)'s offices open in PACIFICO Yokohama's Yokohama International Organizations Center.
- May  $\cdot$  Minato Mirai Expressway Ramp opens.

### 1993

- Feb. · National government approves Yokohama Business Core City Basic Concept.
- June · Cable City Yokohama established.
- July  $\cdot$  The Landmark Tower Yokohama opens (work initiated: 1990).
- Sep. The Bank of Yokohama Head Office Building opens (work initiated: 1990). • Yokohama Royal Park Hotel Nikko (now Yokohama Royal Park Hotel) opens.

### 1994

- Apr. · Kokusai-bashi Bridge (Kokusai-odori Boulevard) opens.
- National Convention Hall of Yokohama opens (work initiated: 1991).
  June- Mitsubishi Juko Yokohama Building opens (work initiated: 1992).
- Dec. · Bay Shore Route of Metropolitan Expressway opens between Haneda and Yokohama Bay Bridge.

### 1995

- Apr. · Yokohama Marine Disaster Prevention Complex completed (work initiated: 1992).
- Reclamation in Shinko District (Ichimonji) authorized (license obtained in 1988).
- Aug. Minato Mirai 21 District holds first joint disaster-preparedness drill.  $1996\,$

### Jan. · Keiyu Hospital opens (work initiated: 1993).

- Sep. · Yokohama Sky opens (work initiated: 1994).
- Nov. · Completion of reclamation in former Takashima Yard District
- (Yohinko-Pool area) authorized (license obtained in 1994).
- Apr. · City plan for Shinko District adopted.
- · Yokohama Sakuragi Post Office opens (work initiated: 1996). June · Minato Mirai 21 District Heating and Cooling Plant 2
- completed (work initiated: 1994). July · Queen's Square Yokohama opens (work initiated: 1994). · Nisseki Yokohama Building opens (work initiated: 1994).
  - Whole of Minato Mirai-odori Boulevard opens, including temporary twolane zone.
  - Kishamichi Promenade opens.

Aug  $\cdot$  The Pan Pacific Hotel Yokohama (now Yokohama Bay Hotel Tokyu) opens. 1998

Mar. Completion of reclamation in Shinko District (between breakwaters) authorized (license obtained in 1996).

June · Yokohama Minato Mirai Hall opens (Small Hall opens in February). 1999

- May · Yokohama Media Tower opens. (Telecommunications Towers opens in October.)(work initiated: 1997)
- Sep. · Shinko District opens.
  - Yokohama World Porters opens (work initiated: 1997).



· Unga Park opens.

- · Part of Aka-Renga Park opens.
- Oct. · Yokohama International Seamen's Center "Navios Yokohama" opens (work initiated: 1997).
- Nov. · Grand Mall Park opens.
- Dec · Shinko Circle Walk opens.

### 2000

- Mar. · Kanagawa Prefectural Police Minatomirai Koban opens (work initiated:1998).
- Oct. · Cross Gate opens (work initiated: 1998).

### 2001

- Apr. · Shinko Park (now CUPNOODLES MUSEUM PARK) opens. July · PACIFICO Yokohama's exhibition halls expanded (work initiated: 1999).
- Sep. · First Yokohama Triennale held.

initiated: 2002).

Productive Sea.

(work initiated: 2006).

Julv · Takashima-Chuo Park opens.

initiated 2006)

(TICAD IV) held.

### 2002

- Mar. · Yamashita Rinko Line Promenade opens.
- $\cdot$  Pedestrian Square in front of Sakuragicho Station completed. Apr.  $\cdot$  Yokohama Aka-Renga Soko and Aka-Renga Park open
- (Aka-Renga Soko renovation work initiated: 2000). May · Yokohama hosts 2002 FIFA World Cup (International Media Center established).

· FUJISOFT ABC Building (now FUJISOFT Building) opens (work

Districts Specially Designated for Corporate Business Investment

in the City of Yokohama (ordinance for encouraging companies to

Kenminkyosai Plaza Building opens (work initiated: 2002).

Apr · Ordinance Concerning Special Assistance Offered to Businesses in

Sep. · Minato Mirai Business Square opens (work initiated: 2002).

June · Yokohama Minatomirai Manyo Club opens (work initiated: 2004).

Nov. · 25th National Convention for the Development of an Abundantly

July · Yokohama Minatomirai Sports Park opens (work initiated: 2005).

Feb. · Keihin Port Office of Ministry of Land, Infrastructure, Transport

June · M. M. MID SQUARE completed (work initiated: 2005).

Dec. · MM Park Building opens (work initiated: 2006).

Plan and Urban Landscape Conference Zone.

Nov. · Brillia Grande Minatomirai completed (work initiated: 2005)

Feb. · M. M. TOWERS FORESIS completed (work initiated: 2004).

Apr. · Implementation of Minato Mirai 21 Central District Landscape

May · The Fourth Tokyo International Conference on African Development

2005

and Tourism's Kanto Regional Development Bureau completed

Yokohama Anpanman Children's Museum & Mall opens (work

Dec. · JICA Yokohama opens (work initiated: 2000).

Feb. · Minatomirai Line opens (work initiated: 1992).

Mar. · Pier Aka-Renga opens (work initiated: 2004).

set up business in the area) takes effect.

June · Land readiustment replotting announced.

Jan. · Marinos Town opens (work initiated: 2005).

Leaf Minatomirai opens (work initiated: 2002).

### 2003

- Sep. · Modification of land readjustment plan authorized (expanded to 101.8ha).
- Oct. · M. M. TOWERS completed (work initiated: 2000).

### 2004

2005

2006

2007

2008

1994

- June · Pacific Royal Court Minatomirai completed (work initiated: 2005).
- Aug. · Takashima 2-chome Pedestrian Bridge opens.
- Oct. · Shincron Head Office opens (work initiated: 2007).
- Dec. · Minato Mirai-hashi Bridge (Kokusai-odori Boulevard) opens.

### 2009

- Feb. · Yokohama Minato Mirai 21 Corporation re-established.
- Apr. · Nippon-maru Memorial Park reopens.
  EXPO Y150:150th Anniversary of Opening of the Port of Yokohama held (through September).
- June  $\cdot$  Zou-no-hana Park opens.
- July · Umi-Festa Yokohama held.
- $\cdot$  Hamamirai Walk and Water Promenade opens.
- Aug. Nissan Motor Co., Ltd., Global Headquarters opens (work initiated: 2007).
- Dec. · Yokohama Blue Avenue opens (work initiated: 2007).

### 2010

- Jan. Implementation of Minato Mirai 21 Shinko District Landscape Plan and Urban Landscape Conference Zone.
- Mar. · TOC Minatomirai opens (work initiated: 2007).
- Minatomirai Pedestrian Bridge opens.
- Apr. · FUJI XEROX R&D SQUARE opens (work initiated: 2008).
- June · Minatomirai Center Building opens (work initiated: 2007).
- Nov. · Asia-Pacific Economic Cooperation Japan 2010 held.

### 2011

- Mar. · Land readjustment completed.
- May · Takashima Suisaisen Park opens.
- Sep. · Cupnoodles Museum opens (work initiated: 2010).
- Dec. Designated FutureCity and Comprehensive Special Zone for International Competitiveness Development.

### 2012

- Jan. · Designated Urban Renaissance Urgent Redevelopment Area · MM Grand Central Tower opens (work initiated: 2009).
- Mar. · YOKOHAMA MITSUI BUILDING opens (work initiated: 2009). · Minato Mirai 21 Area Management Charter enacted.

### 2013

- Mar. · Minato Mirai Tunnel opens.
- June  $\cdot$  The Fifth Tokyo International Conference on African Development (TICAD V) held.
  - · MARK IS Minatomirai opens (work initiated: 2011).
- Aug. · Audi Minato Mirai opens (work initiated: 2012) .
- Oct. · Work begins on MM21 District Block 45 Project (provisional name).
- Nov. · THE GRAND ORIENTAL MINATOMIRAI opens (work initiated: 2012).

### 2014

- Feb. · ANNIVERSAIRE MINATOMIRAI YOKOHAMA opens (work initiated: 2012).
- Mar. · The 38th Intergovernmental Panel on Climate Change (IPCC).
- Apr. · PRYME GALLERY MINATOMIRAI opens (work initiated: 2013).
- May · YOKOHAMA i-MARK PLACE opens (work initiated: 2012).
- Oct. · Shincron Head Office / The Annex opens(work initiated: 2013).
- Work begins on MM21 Shinko District Block 4 Development (Provisional name).
- · Work begins on MM21 District Block 32 Project(Provisional name).
- Dec. · Work begins on OK Minatomirai Head Office Building(Provisional name).

### 2015

- Jan. · Work begins on MM Block 59 Division B Development Project (Provisional name).
- · Global Learning Center opens (work initiated: 2013).
- Mar. · Work begins on Yokohama Nomura Building.





2015

